
# Gridded historical daily database for the Carpathian Region for the 1961-2010 period Summary of the CARPATCLIM project

M. Lakatos, Z. Bihari, T. Szentimrey, S. Szalai and "CARPATCLIM participants"

lakatos.m@met.hu, Hungarian Meteorological Service

Austria: Ingeborg Auer, Johann Hiebl Croatia: Janja Milković Czech Republic: Petr Štěpánek, Radim Tolasz, Pavel Zahradníček Hungary: Zita Bihari, Tamás Kovács, Mónika Lakatos, Andrea Nagy, Ákos Németh, Sándor Szalai, Tamás Szentimrey Poland: Piotr Kilar, Danuta Limanowka, Robert Pyrc Romania: Marius Birsan, Sorin Cheval, Alexandru Dimitrescu, György Deak, Monica Matei Serbia: Igor Antolovic, Milan Dacic, Dragan Mihic, Predrag Petrovic, Tatjana Savic Slovakia: Oliver Bochnicek, Gabriela Ivanakova, Peter Kajaba, Pavol Nejedlik, Pavel Šastný Ukraine: Natalia Gnatiuk, Svitlana Krakovska, Yurii Nabyvanets, Oleg Skrynyk JRC support: Tiberiu Antofie, Jonathan Spinoni, Jürgen Vogt







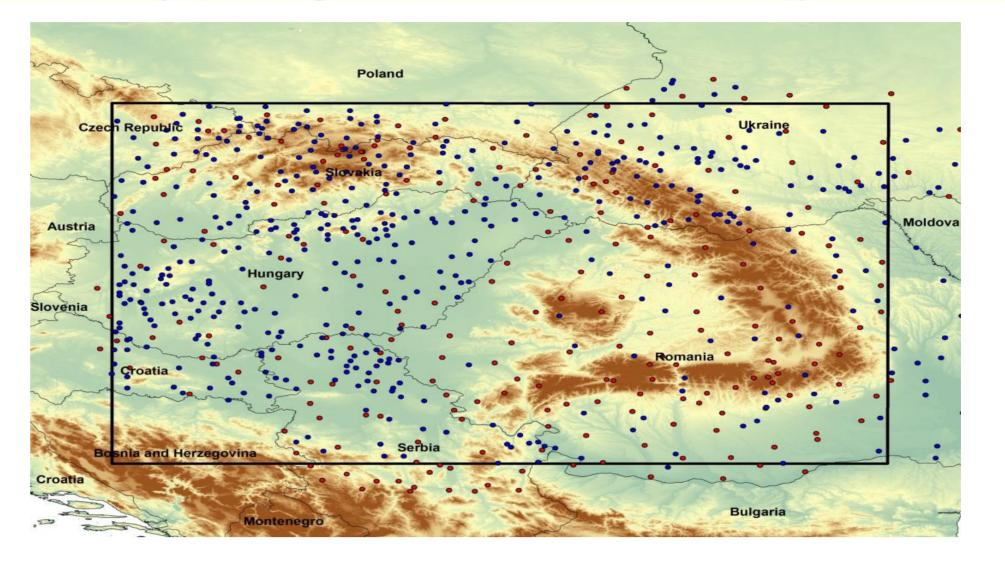








**1. Background and objectives:** The main aim of CARPATCLIM is to improve the climate data source and data access in the Carpathian Region for applied regional climatological studies such as a Climate Atlas and/or drought monitoring, to investigate the fine temporal and spatial structure of the climate in the Carpathian Mountains and the Carpathian basin with unified methods The JRC (European Commission Joint Research Centre) launched a tender call in 2010 for supplying the data demand of its Desert Action activity (JRC, 2010). The consortium led by the Hungarian Meteorological Service (OMSZ) together with 10 partner organizations



2. The target area of the project partly includes the territory of Czech Republic, Slovakia, Poland, Ukraine, Romania, Serbia, Croatia, Austria and Hungary. 415 climate stations and 904

from 9 countries in the region was supported by the JRC to create a daily harmonized gridded dataset during the period between 1961 and 2010.

Variable	Description	units
Та	mean daily air temperature	°C
Tmin	minimum air temperature	°C
Tmax	maximum air temperature	°C
р	accumulated total precipitation	mm
DD	wind direction, degrees	0-360
VV	horizontal wind speed	m/s
Sunshine	sunshine duration	hours
CC	cloud cover	tenths
Rglobal	global radiation	J/cm <sup>2</sup>
RH	relative humidity	%
pvapour	surface vapour pressure	hPa
pair	surface air pressure	hPa
Snow depth	snow depth	cm

# 5. Why MASH for homogenization?

The high quality of times series got through the MASH procedure are guaranteed by the excellent

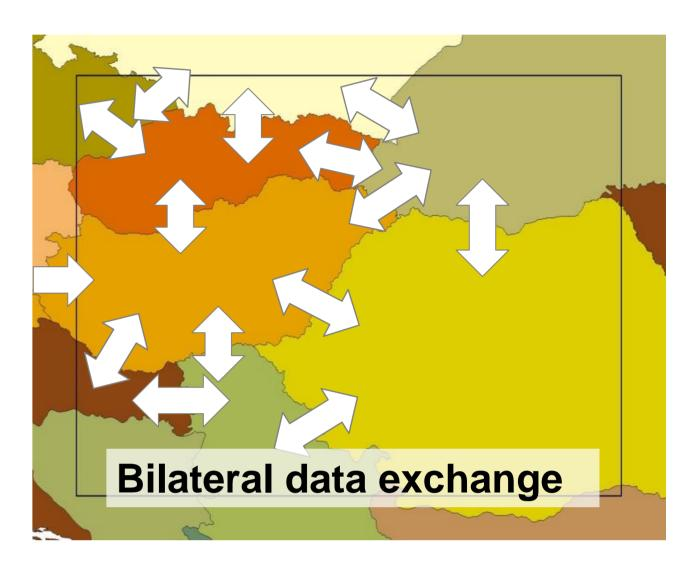
monthly benchmark results from the COST HOME Action (Venema et al, 2012) and the promising outcomes of the daily tests. Moreover, MASH is an automatically working software. Application of manual homogenization methods would be

3. The final outcome of the CARPATCLIM is a ~10 × 10 km resolution homogenized and gridded dataset on daily scale for basic meteorological variables and several climate indicators, 37 in total, on different time scales from 1961 to 2010.

# 7. Structure

Module 1 leader: SHMU Meta data collection, data rescue, near border data exchange, homogenization **4. Methodology:** For ensuring the usage of the largest possible station density, the processing were implemented by the countries themselves using the same methods and software. The commonly used methods were the MASH (Multiple Analysis of Series for Homogenization; Szentimrey, 2011) procedure for homogenization, quality control, and completion of the observed daily data series; and the MISH (Meteorological Interpolation based on Surface Homogenized Data Basis; Szentimrey and Bihari, 2007) for gridding of homogenized daily data series. The harmonization of the datasets was carried out by the exchange of the near border station data of the neighbouring countries before and after homogenization. The snow depth was estimated by ZAMG snow model (D.2.8).

precipitation stations were used in the project to achieve the objectives.



# **Digitized data in Module 1**

Country	Climatological	Precipitation	
Country	stations	stations	
Hungary	1 522 780	0	
Poland	65 700	281 780	
Romania	1 323 490	203 670	
Serbia	9 560	21 900	
Slovakia	255 500	219 000	
Ukraine	9 396 176	1 531 520	

exceptionally labour intensive due to handling huge data series.

In addition, the test results of the homogenization and quality control (e.g., detected errors, degree of inhomogenity of the series system, number of break points, estimated corrections, and certain verification results) are documented in automatically generated tables during the homogenization process.

# 6. Why MISH for gridding?

The MISH method is developed for interpolation of meteorological data, and an adequate mathematical background was developed for the purpose of efficient use of all the valuable meteorological and auxiliary model information. Main advantages of MISH are that the modeling part and the gridding could be run by countries in the project. The gridded daily time series were generated automatically in one step for the 50 years long period.

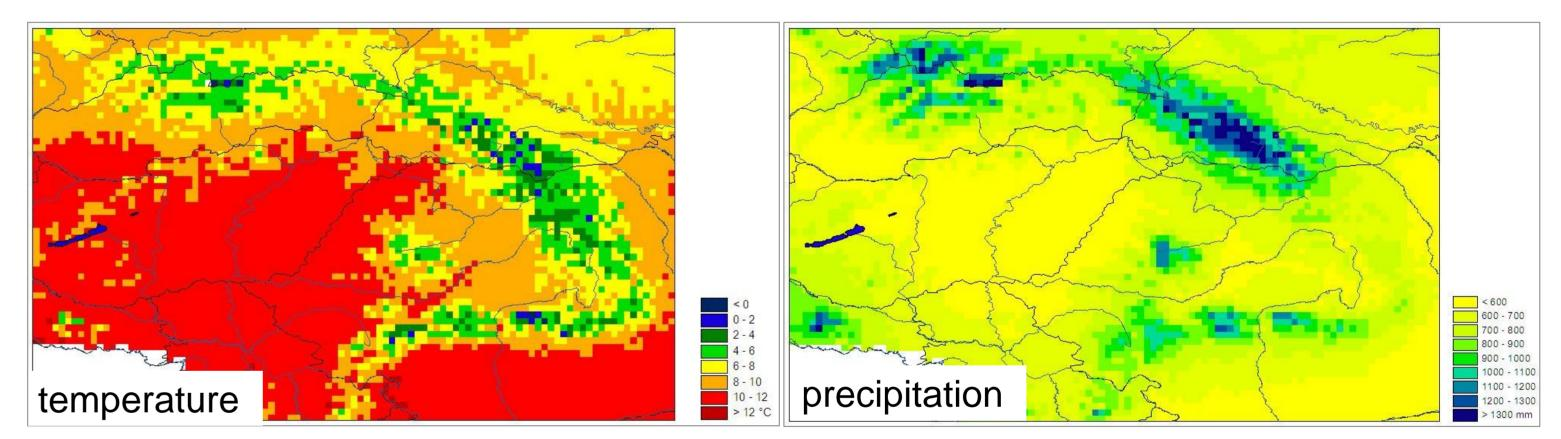
CARPATCLIM

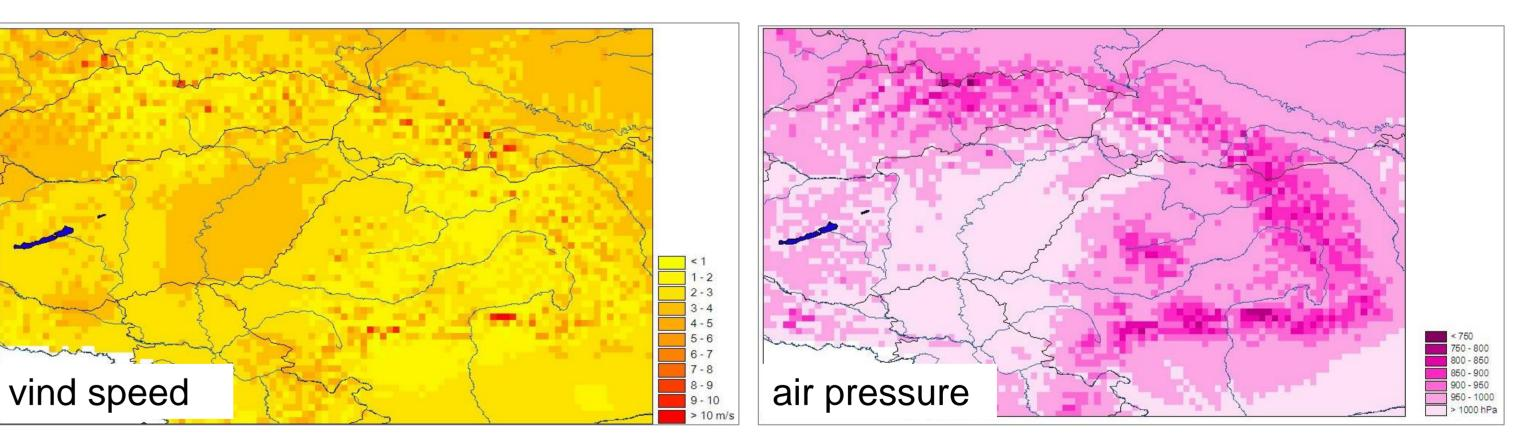
Module 2 leader: OMSZ Data harmonization, creation of the gridded data

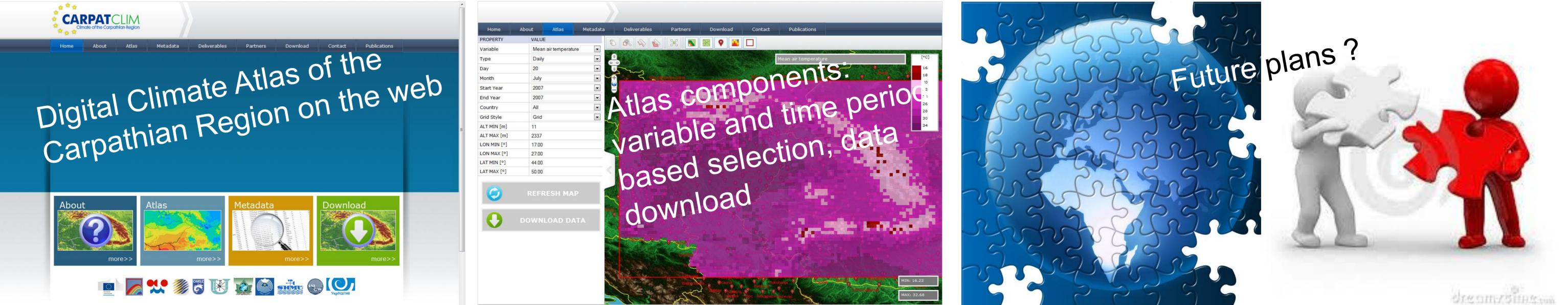
Module 3 leader: RHSS Digital climate atlas, data download, metadata catalogue



### Averages for the 1961-2010 period







#### **References:**

JRC, 2010: Climate of the Carpathian Region. Technical Specifications (Contract Notice OJEU 2010/S 110-166082 dated 9 June 2010).

Szentimrey, T., 2011: Manual of homogenization software MASHv3.03, Hungarian Meteorological Service, pp. 64.

Szentimrey, T. and Bihari, Z., 2007: Mathematical background of the spatial interpolation methods and the software MISH (Meteorological Interpolation based on Surface Homogenized Data Basis). Proceedings from the Conference on Spatial Interpolation in Climatology and Meteorology, Budapest, Hungary, 2004, COST Action 719, COST Office, 17–27.

Venema, V., Mestre, O., Aguilar, E., Auer, I., Guijarro, J.A., Domonkos, P., Vertacnik, G., Szentimrey, T., Štěpánek, P., Zahradnicek, P., Viarre, J., Müller-Westermeier, G., Lakatos, M., Williams, C.N., Menne, M., Lindau, R., Rasol, D., Rustemeier, E., Kolokythas, K., Marinova, T., Andresen, L., Acquaotta, F., Fratianni, S., Cheval, S., Klancar, M., Brunetti, M., Gruber, C., Duran, M.P., Likso, T., Esteban, P. and Brandsma, T., 2012: Benchmarking monthly homogenization algorithms. Climate of the Past 8, 89–115.

D2.8 project deliverable: Final version of gridded datasets of all harmonized and spatially interpolated meteorological parameters, per country, http://www.carpatclimeu.org/pages/deliverables/

# Copernicus Workshop on Climate Observation Requirements 29 June – 2 July 2015 | ECMWF | Reading, United Kingdom

